Municipal District of Pincher Creek No. 9 MUNICIPAL PLANNING COMMISSION

December 6, 2016 6:30 pm Agenda

- 1. Call to Order CAO
- 2. Election of Chairperson
- 3. Election of Vice Chairperson
- 4. Adoption of Agenda
- 5. Minutes
 - a. Minutes of November 1, 2016
- 6. Unfinished Business
- 7. In Camera
- 8. Development Permit Applications
 - a. Development Permit Application No. 2016-56
 Mike Heppner
 Lots 5-6, Block 9, Plan 1993N; Hamlet of Pincher Station
 Placement of Shipping Containers
 - b. Development Permit Application No. 2016-58
 Mike and Leslie Van Rootsellar
 Lot 9, Block 7, Plan 0813924; Hamlet of Beaver Mines
 Secondary Suite

9. Development Reports

- a. Development Officer's Report
 - Report for the month of November 2016

10. Extension Request – Development Permit No. 2012-19

- Report from Development Officer, dated November 29, 2016

11. Correspondence

Nil

- 12. New Business
- **13.** Next Regular Meeting January 3, 2017
- 14. Adjournment

Meeting Minutes of the Municipal Planning Commission November 1, 2016 – 6:30 pm Municipal District of Pincher Creek No. 9 Administration Building

ATTENDANCE

Commission: Chairman Terry Yagos, Reeve Brian Hammond, Councillors Fred

Schoening, Quentin Stevick, Garry Marchuk, and Members Bev

Garbutt and Dennis Olson

Staff: Chief Administrative Officer Wendy Kay, Director of Development and

Community Services Roland Milligan, Planning Advisor Gavin Scott, and

Executive Assistant Tara Cryderman

COMMENCEMENT

Chairman Terry Yagos called the meeting to order, the time being 6:30 pm.

1. **ADOPTION OF AGENDA**

Councillor Quentin Stevick

16/091

Moved that the November 1, 2016 Municipal Planning Commission Agenda, be approved as presented.

Carried

2. **ADOPTION OF MINUTES**

Councillor Fred Schoening

16/092

Moved that the Municipal Planning Commission Minutes of October 4, 2016, be approved as presented.

Carried

3. UNFINISHED BUSINESS

4. **IN CAMERA**

Councillor Garry Marchuk

16/093

Moved that MPC and staff move In-Camera, the time being 6:31 pm.

Carried

Member Bev Garbutt

16/094

Moved that MPC and staff move out of In-Camera, the time being 6:35 pm.

Carried

MINUTES Municipal Planning Commission (MPC) Municipal District of Pincher Creek No. 9 November 1, 2016

5. **DEVELOPMENT PERMIT APPLICATIONS**

a. Development Permit Application No. 2016-53
 Robert Doherty
 Lot 1, Block 1, Plan 0716228; NE 25-4-29 W4M
 Moved-In Accessory Building

Councillor Garry Marchuk

16/095

Moved that the report from the Director of Development and Community Services, regarding Development Permit Application No. 2016-53, for a moved in accessory building, be received;

And that Development Permit Application No. 2016-53, be approved subject to the following Condition(s) and Waiver(s):

Condition(s):

1. That this development meets the minimum provisions as required in Land Use Bylaw 1140-08.

Waiver(s):

- 1. That an 18 m Setback Distance be granted, from the minimum 50 m Setback Distance from an MD Road, for a West Front Yard Setback distance of 32 m from Road Plan 2185Q.
- 2. That a 27 m Setback Distance be granted, from the minimum 50 m Setback Distance from an MD Road, for South Rear Yard Setback distance of 23 m from Road Plan 2185Q.

Carried

b. Development Permit Application No. 2016-54
 Municipal District of Pincher Creek – Ag Services Department
 Plan 7610679, OT; within 32-6-30 W4M – Municipal Airport
 Installation of Shipping Containers

Reeve Brian Hammond

16/096

Moved that the report from the Director of Development and Community Services, regarding Development Permit Application No. 2016-54, for the installation of one (1) Shipping Container, be received:

And that Development Permit Application No. 2016-54, be approved subject to the following Condition(s):

Condition(s):

1. That this development meets the minimum provisions as required in Land Use Bylaw 1140-08.

Carried

MINUTES Municipal Planning Commission (MPC) Municipal District of Pincher Creek No. 9 November 1, 2016

6. **DEVELOPMENT REPORTS**

a. Development Officer's Report

Reeve Brian Hammond

16/097

Moved that the Development Officer's Report, for the month of October, be received as information.

Carried

7. CASTLE ROCK RIDGE PHASE 2 – PERMIT TIMELINE SUSPENSION REQUEST

Reeve Brian Hammond

16/098

Moved that the Municipal Planning Commission grant the applicant's request pursuant to Section 53.19(d) of the LUB, and suspend the timeline for the validity of Development Permits No. 2010-77 through 2010-82, for Phase 2 of the Castle Rock Ridge Wind Power Plant, from December 17, 2016 to December 17, 2017.

Reeve Brian Hammond requested a recorded vote.

Councillor Quentin Stevick – Opposed Member Bev Garbutt – Opposed Councillor Garry Marchuk – Opposed Reeve Brian Hammond – In Favour Councillor Fred Schoening – In Favour Member Dennis Olson – Opposed Councillor Terry Yagos – Opposed Motion Defeated

Councillor Garry Marchuk

16/099

Moved that the Municipal Planning Commission grant the applicant's request pursuant to Section 53.19(d) of the LUB, and suspend the timeline for the validity of Development Permits No. 2010-77 through 2010-82, for Phase 2 of the Castle Rock Ridge Wind Power Plant, from December 17, 2016 to December 17, 2018.

Councillor Fred Schoening requested a recorded vote.

Councillor Terry Yagos – In Favour Member Dennis Olson – In Favour Councillor Fred Schoening – In Favour Reeve Brian Hammond – Opposed Councillor Garry Marchuk – In Favour Member Bev Garbutt – In Favour Councillor Quentin Stevick – Opposed Motion Carried

MINUTES Municipal Planning Commission (MPC) Municipal District of Pincher Creek No. 9 November 1, 2016

8.

8.	CORRESPONDENCE	
	Nil	
9.	NEW BUSINESS	
	No new business was added to the agenda	
10.	NEXT MEETING – December 6, 2016; 6:30 pm.	
11.	ADJOURNMENT	
	Councillor Quentin Stevick	16/100
	Moved that the meeting adjourn, the time being 6:4	8 pm.
		Carried
	· ·	
	Chairperson Terry Yagos	Director of Development and Community
	Municipal Planning Commission	Services Roland Milligan
		Municipal Planning Commission

MD OF PINCHER CREEK

November 30, 2016

TO:

Municipal Planning Commission

FROM:

Roland Milligan, Development Officer

SUBJECT:

Development Permit Application No. 2016-56

1. Application Information

Applicant:

Mike Heppner

Location

Lots 5-6, Block 9, Plan 1993N, 321 King Street

Division:

4

Size of Parcel:

15,000 ft2 / 0.34 acres

Zoning:

Hamlet General Industrial and Warehousing

Development:

Two (2) Shipping Containers

2. Background/Comment/Discussion

- On October 21, 2016, the MD received Development Permit Application No. 2016-56 for the placement of Shipping Containers on a parcel of land within the Hamlet of Pincher Station.
- This application is in front of the MPC because:
 - Within the Hamlet General Industrial and Warehousing Land Use District, shipping container is a discretionary use.
- The application was circulated to the adjacent landowners. At the time of preparing this report, no responses were received.
- Setback from property boundaries are met for all with the exception of the front yard setback.
- The proposed front yard setback (from King Street) is approximately 4.0m. The LUB requirements is 4.6m.
- A waiver of the front yard setback of 0.6m is required, approximately 13%. However, the existing building is approximately 3m from King Street.

Recommendation No. 1:

That the report from the Director of Development and Community Services, regarding Development Permit Application No. 2016-56, for the placement of two (2) Shipping Containers, be received;

And that Development Permit Application No. 2016-56, be approved subject to the following Condition(s) and Waiver(s):

Condition(s):

1. That this development meets the minimum provisions as required in Land Use Bylaw 1140-08.

Waiver(s):

1. That an 0.6 m Setback Distance be granted, from the minimum 4.6 m Front Yard Setback Distance, for a Front Yard Setback distance of 4.0 m from King Street.

Recommendation No. 2:

That Development Permit Application No. 2016-56 be approved subject to any conditions as determined by the Municipal Planning Commission.

Recommendation No. 3:

That Development Permit Application No. 2016-56 be denied, with reasons provided.

3. Enclosures

Supporting Documents:

Enclosure No. 1 Development Permit Application No. 2016-56 and supporting documents

Respectfully Submitted,

Roland Milligan

Reviewed by: Wendy Kay, CAO (Koy Koy Koy Koy)

Location of Proposed Development 321 King Street

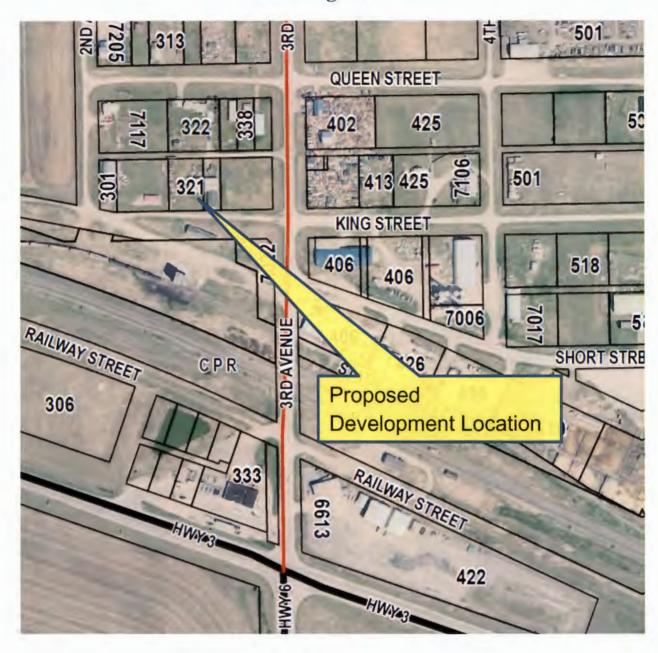


Photo of Existing Shipping Container





Municipal District of Pincher Creek

P.O. Box 279

300

Pincher Creek, AB TOK 1W0

Phone: 403.627.3130 • Fax: 403.627.5070

Appendix B

DEVELOPMENT PERMIT APPLICATION

Il grey areas will be completed by the Planning Authority DEVELOPMENT PERMIT APPLICATION NO. 2016-56	
Pate Application Accepted 30/6/10/21 RECEIPT NO. 28954	ту 🕏
PERMIT FEE \$\frac{\$100.00 \text{ Permitted}}{\$150.00 \text{ Discretional}}\$ Part Application Accepted \(\frac{2016\text{10}\text{2}\text{2}}{\$150.00 \text{ Discretional}}\$ PERMIT FEE \$\frac{\$100.00 \text{ Permitted}}{\$150.00 \text{ Discretional}}\$ PERMIT FEE \$\frac{\$100.00 \text{ Permitted}}{\$100.00 \text{ Discretional}}\$ PERMIT FEE \$\$100.	
MPORTANT: This information may also be shared with appropriate government / other agencies and may also be ept on file by those agencies. This information may also be used by and for any or all municipal programs and ervices. The application and related file contents will become available to the public and are subject to the provisions of the Freedom of Information and Protection of Privacy Act (FOIP). If you have any questions about the collection of this information, please contact the Municipal District of Pincher Creek No. 9	
ECTION 1: GENERAL INFORMATION	
applicant: Mike Heppur	
ddress: 322 Queen St Po. Box 782 Pincher Creek	(
elephone: 780-999-7210 Email: Mikehepp@hotmail.Com	
wner of Land (if different from above):	
ddress: Telephone:	
nterest of Applicant (if not the owner):	
ECTION 2: PROPOSED DEVELOPMENT	
We hereby make application for a Development Permit under the provisions of Land Use Bylaw No. in accordance ith the plans and supporting information submitted herewith and which forms part of this application.	
ith the plans and supporting information submitted herewith and which forms part of this application. brief description of the proposed development is as follows:	
ith the plans and supporting information submitted herewith and which forms part of this application.	
ith the plans and supporting information submitted herewith and which forms part of this application. brief description of the proposed development is as follows:	
ith the plans and supporting information submitted herewith and which forms part of this application. brief description of the proposed development is as follows:	
brief description of the proposed development is as follows: 2 Sea Cans For Storage	
brief description of the proposed development is as follows: 2 Sea Cans For Storage egal Description: Lot(s) 5, 6	
brief description of the proposed development is as follows: 2 Sea Cans For Storage egal Description: Lot(s) 5, 6 Block 9	
ith the plans and supporting information submitted herewith and which forms part of this application. brief description of the proposed development is as follows: 2 Sea Cans For Storage egal Description: Lot(s) 5, 6 Block 9 Plan 1993 N Quarter Section Pincher Station	
ith the plans and supporting information submitted herewith and which forms part of this application. brief description of the proposed development is as follows: 2 Sea Cans For Storage egal Description: Lot(s) 5,6 Block 9 Plan 1993 N	

Municipal District of Pincher Creek, No. 9

Land Use Bylaw 1140-08

	UIREMENT	rs			
Land Use District:	tamlet (Seneral	laintentral	E Divisi	ion: 4
☐ Permitted Use	Disc	retionary Use	u	jarehousin	9
Is the proposed develor		within 100 met	res of a swamp, g	gully, ravine, coule	e, natural
☐ Yes	☑ No				
Is the proposed develo	pment belo	ow a licenced da	am?		
☐ Yes	☑ No				
ls the proposed develo	pment site	situated on a s	lope?		
☐ Yes	☑ No				
If yes, approxim	ately how m	nany degrees of s	slope?deg	rees	
Has the applicant or a geotechnical evaluatio				ope stability study	or
☐ Yes	□ No	☐ Don't kn	ow 🛮 N	ot required	
Could the proposed de	evelopment	be impacted by	a geographic fe	ature or a waterbo	dy?
	☑ No	☐ Don't thi			
PRINCIPAL BUILDING			Proposed	By Law Requirements	Conforms
(1) Area of Site					
(2) Area of Building					
			1		
(3) %Site Coverage by E	Building				
(4) Front Yard Setback	Building				
(4) Front Yard Setback Direction Facing:	Building				
(4) Front Yard Setback Direction Facing:	Building				
(4) Front Yard Setback Direction Facing: (5) Rear Yard Setback Direction Facing: (6) Side Yard Setback:	Building				
(4) Front Yard Setback Direction Facing: (5) Rear Yard Setback Direction Facing:	Building				
(4) Front Yard Setback Direction Facing: (5) Rear Yard Setback Direction Facing: (6) Side Yard Setback: Direction Facing:	Building				
(4) Front Yard Setback Direction Facing: (5) Rear Yard Setback Direction Facing: (6) Side Yard Setback: Direction Facing: (7) Side Yard Setback: Direction Facing:	Building				
(5) Rear Yard Setback Direction Facing:(6) Side Yard Setback: Direction Facing:(7) Side Yard Setback:		paces			

ACCESSORY BUILDING SHIPPING CON	CINOS Proposed	By Law Requirements	Conforms	
(1) Area of Site	2086.502			
(2) Area of Building GACG2	. 59.5mz			
(3) %Site Coverage by Building	28%	MA		
(4) Front Yard Setback Direction Facing:	An	4.lom	OG WEE OUP.	13
(5) Rear Yard Setback Direction Facing:	30m	3m	YES	
(6) Side Yard Setback: Direction Facing: wes (.25~	3m	YES	
(7) Side Yard Setback: Direction Facing:	13-	3 m	753	
(8) Height of Building	2.4m	15.2m	YES	
(9) Number of Off Street Parking Spaces		Light 1		

Other Supporting Material Attached (e.g. site plan, architectural drawing)

SECTION 4: DEMOLITION	
Type of building being demolished :	
Area of size:	
Type of demolition planned:	
SECTION 5: SIGNATURES (both signatures required)	

The information given on this form is full and complete and is, to the best of my knowledge, a true statement of the facts in relation to this application for a Development Permit.

I also consent to an authorized person designated by the municipality to enter upon the subject land and buildings for the purpose of an inspection during the processing of this application.

DATE: 21-0CT-2016

Site Plan

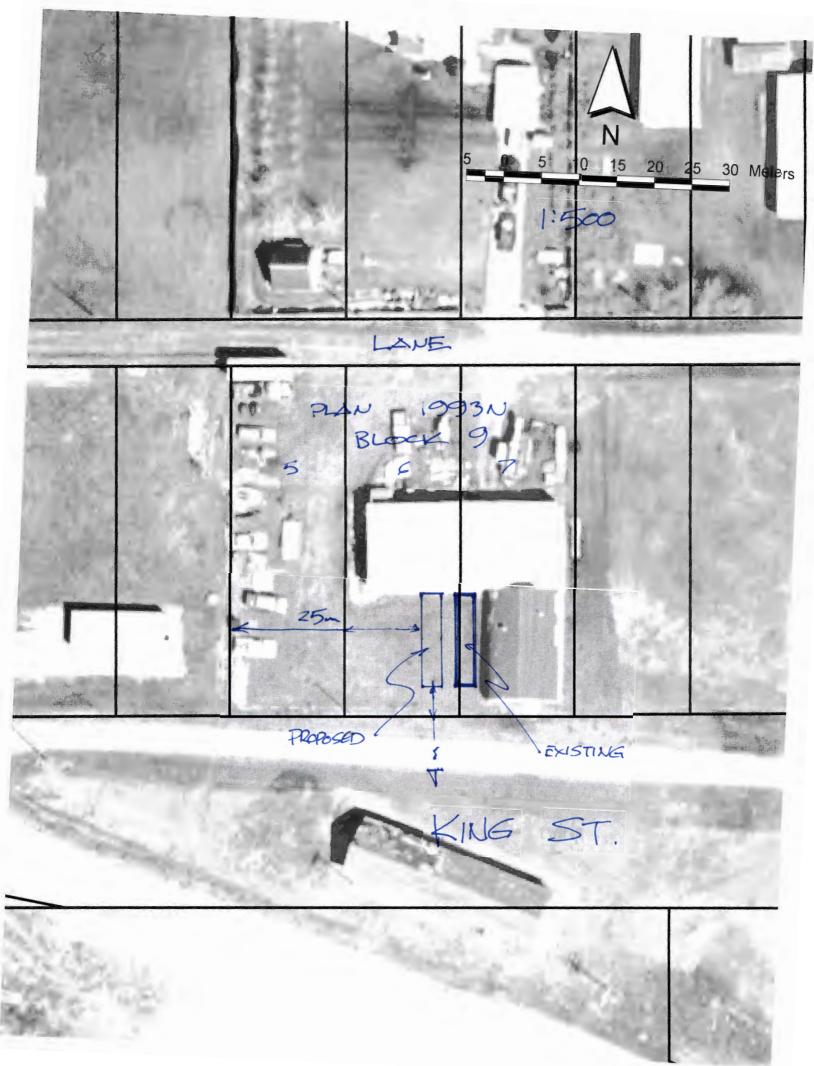
Applicant

Registered Owner

Information on this application form will become part of a file which may be considered at a public meeting.

IMPORTANT NOTES:

- 1. In addition to completing this application form in its entirety, an application for a development permit shall be accompanied by the following information, where relevant:
 - (a) a lot plan at scale to the satisfaction of the Development Officer showing the size and shape of the lot, the front, rear and side yards, any provision for off-street loading and vehicle parking, access to the site, and the location of public utility lines, waterbodies and treed areas;
 - (b) a scaled floor plan and elevations where construction is proposed;
 - (c) at the discretion of the Development Officer, a Real Property Report as proof of location of existing development and a copy of the Duplicate Certificate of Title indicating ownership and encumbrances:
 - (d) if the applicant is not the registered owner, a written statement, signed by the registered owner consenting to the application and approving the applicant as the agent for the registered owner.
- 2. A non-refundable processing fee of an amount determined by Council shall accompany every application for a development permit.
- 3. Failure to complete the application form fully and supply the required information, plans and fee may cause delays in processing the application.
- 4. THE DEVELOPMENT OFFICER MAY REFUSE TO ACCEPT AN APPLICATION FOR A DEVELOPMENT PERMIT WHERE THE INFORMATION REQUIRED HAS NOT BEEN SUPPLIED OR WHERE THE QUALITY OF SUCH INFORMATION IS INADEQUATE TO PROPERLY EVALUATE THE APPLICATION.
- 5. All development permits shall contain the following informative:
 - "ANY DEVELOPMENT CARRIED OUT PRIOR TO THE EFFECTIVE DATE OF THE APPROPRIATE DEVELOPMENT PERMIT IS DONE SOLELY AT THE RISK OF THE APPLICANT AND/OR LANDOWNER."
- 6. In accordance with the Municipal Government Act, a decision on a completed application must be made within 40 days. After the 40-day period the applicant may deem the application refused and file an appeal within 14 days of the expiry of the decision date.
- 7. Every approach to a residence is entitled to an approach number sign supplied by the municipality. If your location does not already have a sign, please contact the MD Administration Office to make arrangements as soon as your approach has been constructed.



MD OF PINCHER CREEK

November 30, 2016

TO: Municipal Planning Commission

FROM: Roland Milligan, Development Officer

SUBJECT: Development Permit Application No. 2016-58

1. Application Information

Applicant: Mike and Leslie Van Rootselaar

Location Lot 9, Block 7, Plan 0813924; Hamlet of Beaver Mines

Division: 3

Size of Parcel: 22,711 ft2 / 0.52 acres

Zoning: Hamlet Single Detached Residential

Development: Secondary Suite

2. Background/Comment/Discussion

- On March 11, 2015, the MD issued a permitted use development permit for a single detached residence on this parcel.
- The MD had not received a detailed set of construction drawings initially, relying on a small footprint sketch showing the location of the building.
- During the Safety Codes inspections of the construction, the MD was notified by our Safety Codes service provider that a Secondary Suite was constructed within the basement of the new residence.
- As a result, the MD contacted the developer and requested that they make application for the Secondary Suite to bring the development into compliance.
- On November 2, 2016, the MD received Development Permit Application No. 2016-58 for a Secondary Suite within a single detached residence currently being constructed within the Hamlet of Beaver Mines.
- From the Land Use Bylaw:

6.129 Secondary Suites

An additional dwelling unit located in a single-detached residence, which is separate or subordinate to the primary residence. The unit must have a separate entrance from the principal dwelling, either from a common indoor landing or directly from the exterior of the house. "Garden suite", "Surveillance suite", "Secondary farm residence" and "Secondary residence" are separate uses.

- This application is in front of the MPC because:
 - Within the Hamlet Single Detached Residential Land Use District, secondary suite is a discretionary use. .
- The application was circulated to the adjacent landowners. At the time of preparing this report, no responses were received.
- Setback from property boundaries are met.

Recommendation No. 1:

That the report from the Director of Development and Community Services, regarding Development Permit Application No. 2016-58, for the development of a Secondary Suite within a Single Detached Residence, be received;

And that Development Permit Application No. 2016-58, be approved subject to the following Condition(s) and Waiver(s):

Condition(s):

1. That this development meets the minimum provisions as required in Land Use Bylaw 1140-08.

Recommendation No. 2:

That Development Permit Application No. 2016-58 be approved subject to any conditions as determined by the Municipal Planning Commission.

Recommendation No. 3:

That Development Permit Application No. 2016-58 be denied, with reasons provided.

3. Enclosures

Supporting Documents:

Enclosure No. 1 Development Permit Application No. 2016-58 and supporting documents

Respectfully Submitted,

Roland Milligan

Reviewed by: Wendy Kay, CAO (Kay bovenier 30, 2016

Location of Proposed Development 317 First Avenue Hamlet of Beaver Mines



Photo from First Avenue





All grey areas will be completed by the Planning Authority

Municipal District of Pincher Creek

P.O. Box 279

Pincher Creek, AB TOK 1W0

Phone: 403.627.3130 • Fax: 403.627.5070

DEVELOPMENT PERMIT APPLICATION

		DEVELOPMENT PE	RMIT APPLICATION NO. 3010 - 58
Date Application Receive	red 2016/11/02		PERMIT FEE \$100.00 Permitte
Date Application Accept			RECEIPT NO. \$150.00 Discreti
Tax Roll # 4254.	040 317	Firstavenu	e
kept on file by those age services. The application a of the Freedom of Informa	encies. This information and related file contents ation and Protection of F	n may also be used by an s will become available to th	nment / other agencies and may also be of for any or all municipal programs and the public and are subject to the provisions have any questions about the collection of
SECTION 1: GENERA	L INFORMATION		
Applicant: Mike	+ Leslie	Van Rootsel	aal
Address: Box 6	037, Pict	ure Butte,;	AB TOKIVO
Геlерhone: <u>403-3</u>	30-3610	Email: <u>Lesti'e</u>	-Oproroots.ca
Owner of Land (if diffe	erent from above): _		
Address:			Telephone:
nterest of Applicant (i	if not the owner):		
SECTION 2: PROPOS	SED DEVELOPMENT		
		Permit under the provision ed herewith and which form	ns of Land Use Bylaw No. in accordance is part of this application.
A brief description of t	the proposed develo	opment is as follows:	
Approx 10	000 sq' C	alon type he	ouse with
suite in 1	basement	`	
Legal Description: L	.ot(s)		
В	Block		
Р	Plan <u>08139</u>	2 4	
	•	14 SEC 10-	6-2-5
stimated Completion			

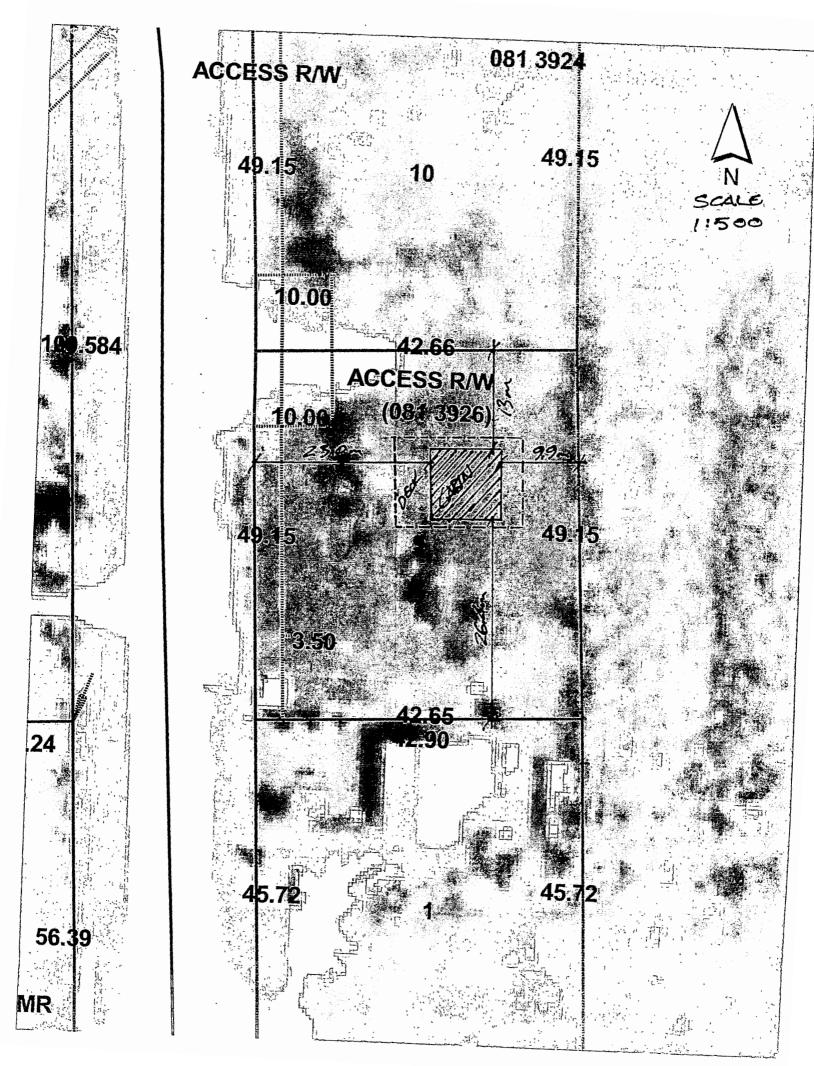
Municipal District of Pincher Creek, No. 9 Land Use Bylaw 1140-08 Appendix B

Land Use District: Hamlet Single Det	ached Residentia	Divisi	on: <u>3</u>
☐ Permitted Use ☑ Discretionary U	Jse		
s the proposed development site within 100 drainage course or floodplain?	metres of a swamp, g	jully, ravine, coule	e, natural
☐ Yes ☐ No			
s the proposed development below a licence	ed dam?		
☐ Yes No			
s the proposed development site situated or	n a slope?		
☐ Yes ☐ No			
If yes, approximately how many degrees	s of slope? deg	rees	
las the applicant or a previous registered ov geotechnical evaluation of the proposed dev		pe stability study	or
☐ Yes ☐ No ☐ Dor	n't know	ot required	
Could the proposed development be impacted Dorn No Dorn Dorn	ed by a geographic fe		dy?
PRINCIPAL BUILDING	Proposed	By Law Requirements	Conforms
1) Area of Site	2096 sgm		
2) Area of Building	965g.m	min 74.5m ²	yes
3) %Site Coverage by Building	4.67.	\$ 35%	yes
4) Front Yard Setback Direction Facing:	23.0m	lem	ve5
5) Rear Yard Setback Direction Facing:	9.9m	7.5m	Yes
6) Side Yard Setback: Direction Facing:	26.4m	1.5m	yes
7) Side Yard Setback: Direction Facing: No M	13 m	1.5m	ves
(8) Height of Building	as'	4 a 7.9 ft	yes
(9) Number of Off Street Parking Spaces	6	min. asp perdevelling	Ves
Other Supporting Material Attached (e.g. site pla	an, architectural drawin	g)	1

ACCESSORY BUILDING	Proposed	By Law Requirements	Conforms
(1) Area of Site			
(2) Area of Building			
(3) %Site Coverage by Building			
(4) Front Yard Setback Direction Facing:			
(5) Rear Yard Setback Direction Facing:			
6) Side Yard Setback: Direction Facing:			
7) Side Yard Setback: Direction Facing:			
8) Height of Building			
(9) Number of Off Street Parking Spaces			
SECTION 4: DEMOLITION			
SECTION 4: DEMOLITION Type of building being demolished:			
Type of building being demolished :			
Type of building being demolished :			
SECTION 4: DEMOLITION Type of building being demolished : Area of size: Type of demolition planned: SECTION 5: SIGNATURES (both signatures re			
Type of building being demolished : Area of size: Type of demolition planned: SECTION 5: SIGNATURES (both signatures re	quired) omplete and is, to	the best of my kno	owledge, a tri
Type of building being demolished : Area of size: Type of demolition planned:	quired) omplete and is, to for a Development I	the best of my kno Permit. to enter upon the s	
Type of building being demolished :	quired) omplete and is, to for a Development I	the best of my kno Permit. to enter upon the s	
Type of building being demolished : Area of size: Type of demolition planned: SECTION 5: SIGNATURES (both signatures restatement of the facts in relation to this application also consent to an authorized person designated	quired) omplete and is, to for a Development I	the best of my kno Permit. to enter upon the s	

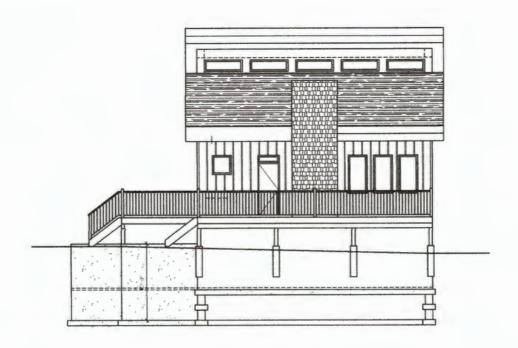
Information on this application form will become part of a file which may be considered at a public meeting.

99:ch

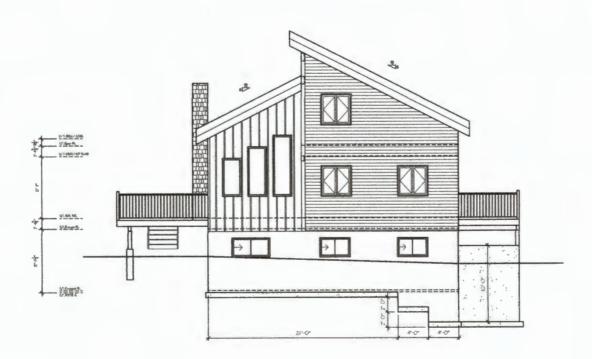


IMPORTANT NOTES:

- 1. In addition to completing this application form in its entirety, an application for a development permit shall be accompanied by the following information, where relevant:
 - (a) a lot plan at scale to the satisfaction of the Development Officer showing the size and shape of the lot, the front, rear and side yards, any provision for off-street loading and vehicle parking, access to the site, and the location of public utility lines, waterbodies and treed areas;
 - (b) a scaled floor plan and elevations where construction is proposed;
 - (c) at the discretion of the Development Officer, a Real Property Report as proof of location of existing development and a copy of the Duplicate Certificate of Title indicating ownership and encumbrances:
 - (d) if the applicant is not the registered owner, a written statement, signed by the registered owner consenting to the application and approving the applicant as the agent for the registered owner.
- 2. A non-refundable processing fee of an amount determined by Council shall accompany every application for a development permit.
- 3. Failure to complete the application form fully and supply the required information, plans and fee may cause delays in processing the application.
- 4. THE DEVELOPMENT OFFICER MAY REFUSE TO ACCEPT AN APPLICATION FOR A DEVELOPMENT PERMIT WHERE THE INFORMATION REQUIRED HAS NOT BEEN SUPPLIED OR WHERE THE QUALITY OF SUCH INFORMATION IS INADEQUATE TO PROPERLY EVALUATE THE APPLICATION.
- 5. All development permits shall contain the following informative:
 - "ANY DEVELOPMENT CARRIED OUT PRIOR TO THE EFFECTIVE DATE OF THE APPROPRIATE DEVELOPMENT PERMIT IS DONE SOLELY AT THE RISK OF THE APPLICANT AND/OR LANDOWNER."
- 6. In accordance with the Municipal Government Act, a decision on a completed application must be made within 40 days. After the 40-day period the applicant may deem the application refused and file an appeal within 14 days of the expiry of the decision date.
- 7. Every approach to a residence is entitled to an approach number sign supplied by the municipality. If your location does not already have a sign, please contact the MD Administration Office to make arrangements as soon as your approach has been constructed.



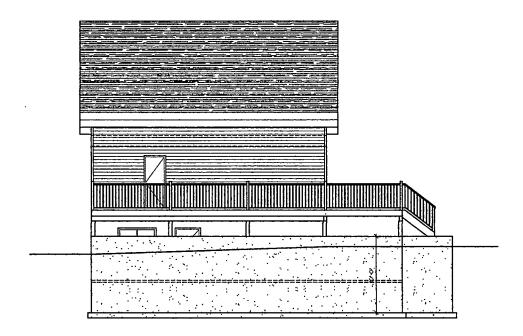
1 FRONT ELEVATION 1/8" = 1'-0"



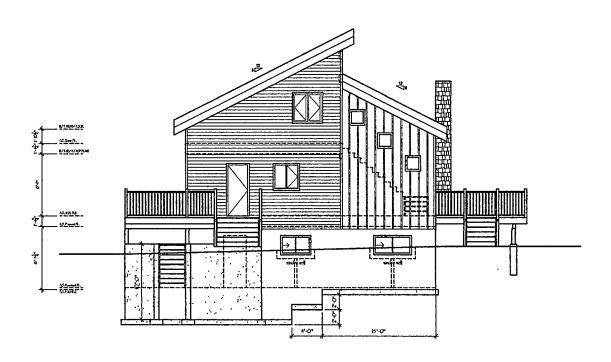
JOB NO. WINDSHAPE DATE DISTRIBUTION DRAWN BY:	10	Q		SHEET NO.
---	----	---	--	-----------

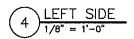
Project Title Van Rootsellar Cottage	CLEANLINES
Address P	DRAFTING AND DESIGN
Drawing Title ELEVATIONS	928 21st Avenue, Cooldale, Alberta su se e. (ett se-mit (ett) se-mit

MOTE. THESE DIVINISIOS ROLLAND THE PROPERTY OF CLEMILIES DIVINITIOS. THE CONTINUCTOR & SUDCONTRACTOR & SUDCONTRACTOR & SUDCONTRACTOR & SUDCONTRACTOR & SUDCONTRACTOR & SUDCONTRACTOR OF CONTINUTION DIVINITION OF CONTRACTOR OF CONTRACTOR. ALL OFFICE OF CONTRACTOR OF CONTRACTOR. ALL OBSERVATIONS SHALL CONFORM TO THE CRIMBING BULDING CODES, PLANG MAY OF CONTRACTOR OF CONTRACTOR. ALL OBSERVATION SHALL CONFIDENT OF THE CONTRACTOR OF CODES, PLANG MAY OF CAMPIERS OF CONTRACTOR OF CO



REAR ELEVATION 1/8" = 1'-0"

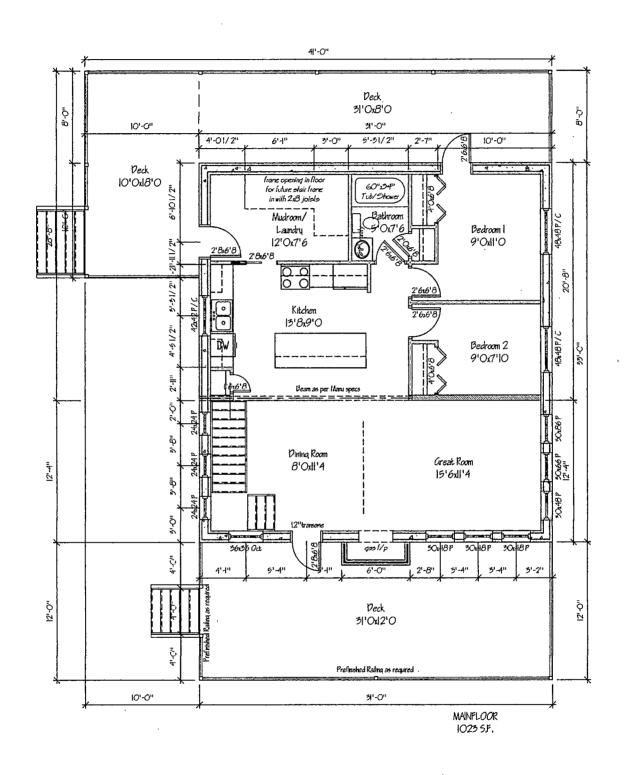


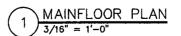


JOB NO. We contain DATE No. 11.2014 DRAWN BY:	10	2 2
---	----	--------

Project Title Van Rootsellor Cottage	CLEANLINES
	DRAHTING AND DESIGN.
Drawing Title ELEVATIONS	928 21st Avenue, Cooldale, Alberta

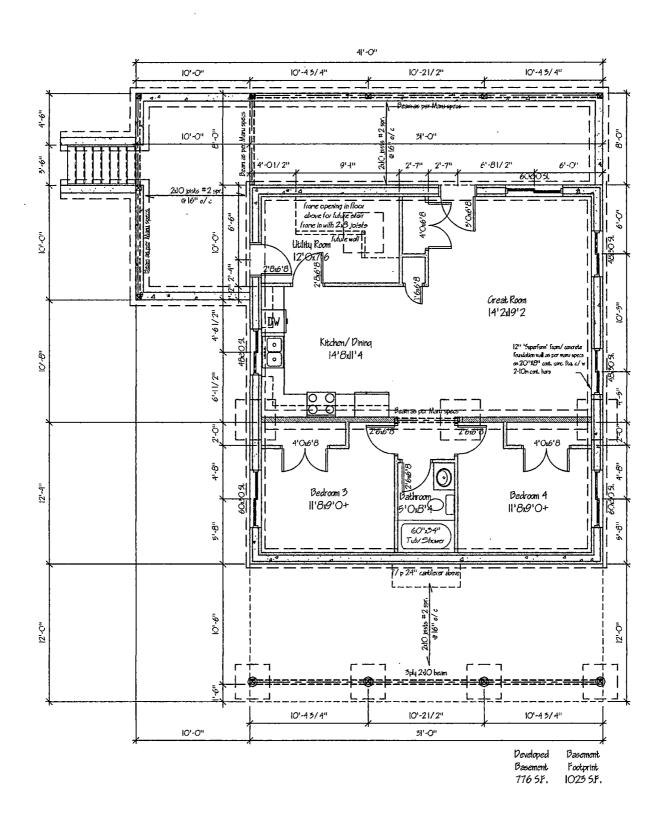
MOTE: NESS DRAWNES ROMAN THE PROPERTY OF CLEARLINGS DRAFTING, THE CONTRACTION A SECONOMIZATION & SECONOMIZATION AS SECONOMIZATION AS SECONOMIZATION AS SECONOMIZATION OF DRAFTINGS IN THE STATE OF CONSTRUCTION. ALL OF CONSTRUCTION SHALL CONTRACT TO MAD CONTRACT SHALL CONTRACT OF CONSTRUCTION. ALL OF CLEARLINGS DRAFT SHALL CONTRACT OF CONSTRUCTION. ALL OF CLEARLINGS DRAFTING ASSESSMENT OF CLEARLINGS TO CONTRACT OF CLEARLINGS OF CONTRACT OF CONTR





PAR OF ST. A. HE	Project Title Van Rootsellar Cottage Address	CLEANLINES
OF OF OF OR NO.	?	928 21st Avenue, Coaldale, Alberta

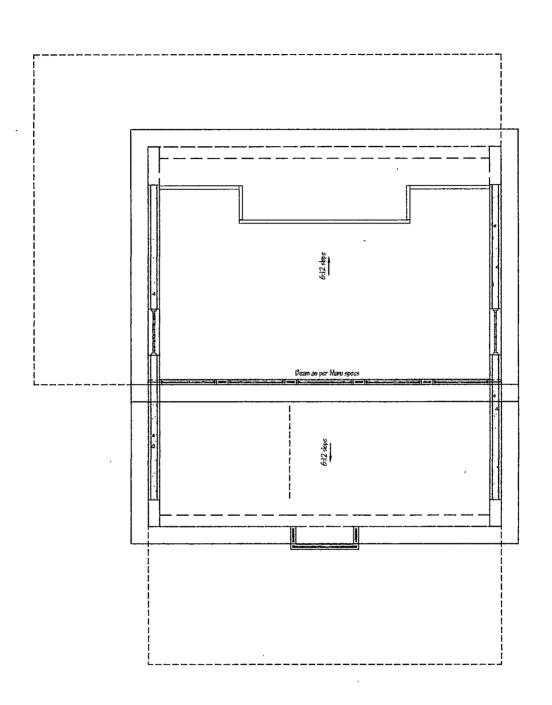
NOTE: THESE DRAWNESS REDARN THE PROPERTY OF CLEANLINES DRAFTING. THE CONTRINCTOR & SUBCONTRACTIONS (TRADES) ARE RESPONSEDLE FOR CHECKING ALL INDEPENDENCES OF THE PROPERT MAY DESCRIBENCES TO SAID COMPANY FOR ADMISTRATIONS, PROOR TO THE START OF CONSTRUCTION, AND ADMISTRATION OF THE PROPERTY OF CONSTRUCTION OF THE PROPERTY OF CONSTRUCTION OF THE PROPERTY OF CONSISTENCES OF THE PROPERTY OF THE PROP

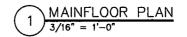


1 BASEMENT PLAN
3/16" = 1'-0"

F	1	Project Title Van Rootsellar Cottags	CLEANLINES
OF NO NAME OF THE PARTY OF NAME OF THE PARTY	11		DRAFTING AND DESIGN.
H. J.	IJ	Drowing Title BASEMENT PLAN	928 21st Avenue, Cooldate, Alberta

NOTE: THESE DRAWINGS REMAIN THE PROPERTY OF CLEANLINES DRAFTING. THE CONTRACTOR & SUBCOMFRACTORS (TRADES) ARE RESPONSIBLE FOR CHECKING ALL DEBULS & CHILDRON ON DRAWINGS & WILL REPORT ANY DISCREPANCES TO SAID COMPANY FOR A QUASITIANTS, PROPER TO THE STATE OF CONSTRUCTION, ALL CONSTRUCTION AND CONTRACT OF CONTRACTOR AND CONTRACT OF CONTRACT ON CONTRACT OF CONTRACT OF CONTRACT OF CONTRACT ON CONTRACT OF CONTRACT ON CONTRACT OF CONTRACT ON CONTRACT ON CONTRACT ON CONTRACT OF CONTRACT ON CONTRACT O

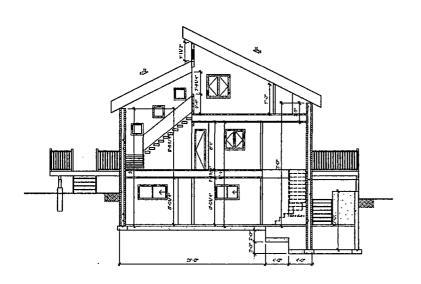







Project Title Van Rootseller Cottage	CLEANLINES
Address ?	DRAFTING AND DESIGN
Drawing Title MAINFLOOR PLAN	928 21st Avenue, Coaldale, Alberta

(NOTE: THESE DRAWINGS REMAIN THE PROPERTY OF CLEANLINES DRAFTING, THE)
CONTRACTOR & SUBCONTRACTORS (TRADES) ARE RESPONSIBLE FOR CHECKING ALL
DETAILS & DUENSIONS ON DRAWINGS & WILL REPORT ANY DISCREPANCES TO SAID I
COMPANY FOR ADJUSTMENTS, PROR TO THE START OF CONSTRUCTION, ALL
CONSTRUCTION SHALL CONFORM TO THE CURRENT BUILDING CODES, PLANS MAY
I NOT BE DUPLICATED OR RESOLD IN WHOLE OR IN PART WITHOUT WRITTEN CONSENT [
OF CLEANLINES DRAFTING. WE RESERVE THE RIGHT TO MAKE CHANGES TO OUR
PLANS AND OUR PRICES WITHOUT NOTICE, CONSTRUCTION MAY DEVIATE FROM PLAN
OUMENSIONS BY A RESONABLE AMOUNT OF ERROR, ALL PLANS ARE COPYRIGHT.

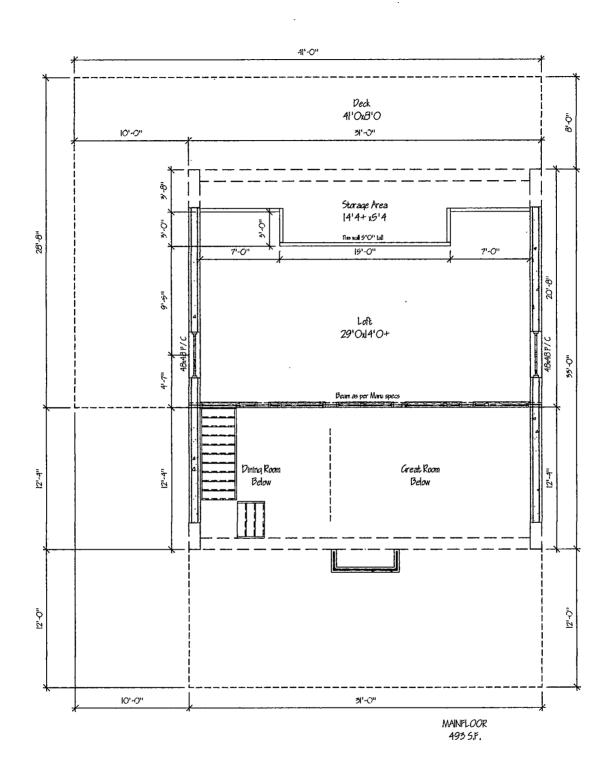


1 SECTION A-A

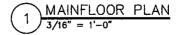








CLEAN LINES DRAFTING AND DESIGN
928 21st Avenue, Cooldole, Alberto



8			¥	Project Title Van Rootsellar Cattage	
B NAV BLACE BLACE ON BO	0	4 8		Address ?	
(" ")			ة ا	Drawing Title MAINFLOOR PLAN	



DIRECTOR OF DEVELOPMENT AND COMMUNITY SERVICES REPORT November 2016

Development / Community Services Activities includes:

•	November 1	Municipal Planning Commission
•	November 4	Plains Midstream Proactive Planning Meeting
•	November 8	Policy and Plans Meeting
•	November 8	Council Meeting
•	November 9	Joint Health and Safety Meeting
•	November 10	Staff Meeting
•	November 10	Table Top Exercise
•	November 15	Pincher Creek Humane Society – Harbouring Animals Agreement
•	November 18	Contaminated Sites Meeting
•	November 22	Policy and Plans Meeting
•	November 22	Council Meeting
•	November 24	Emergency Commission Meeting
		-

PLANNING DEPARTMENT STATISTICS

Development Permits Issued by the Director for November 2016

No.	Applicant	Division	Legal Address	Development
2016-59	Gina Jo Ann Marr	1	SE 30-3-29 W4M	Manufactured Home
2016-60	Jim Green	1	NW 19-3-29 W4M	Accessory Building
2016-61	Margaret Moen	1	SW 36-8-1 W5M	Cabin
2016-62	Brad Boese	2	NE 34-5-29 W4M	Residential Additions
2016-65	Davis Properties Ltd.	2	NE 34-6-30 W4M	Temporary Auto Sales
2016-66	Russell and Tamara Domolewski		Lot 1, Block 1, Plan 0815617; NW 22-5-29 W4M	Singlewide Manufactured Home with Addition

Development Permits Issued by Municipal Planning Commission for November 2016

No.	Applicant	Division	. Legal Address	Development
2016-53	Robert Doherty		Lot 1, Block 1, Plan 0716228; NE 25-4-29 W4M	Moved In Accessory Building Garage
2016-54	MD of Pincher Creek	1 4	Plan 7610679; OT; N 32-6-30 W4M	Shipping Container at Airport

Development Statistics to Date

DESCRIPTION	November 2016	2016 to Date	November 2015	2015	2014
Dev Permits Issued	8 6-DO / 2-MPC	62 40–DO /22–MPC	9 7–DO /2–MPC	70 54–DO /16–MPC	68 47 – DO /21– MPC
Dev Applications Accepted	9	66	9	78	73
Utility Permits Issued	2	23	3	31	23
Subdivision Applications Approved	0	11	0	12	8
Rezoning Applications Approved	0	0	0	1	2
Seismic / Oil / Gas	0	10	0	19	0
Compliance Cert	3	27	3	21	28

RECOMMENDATION:

That the report for the period ending November 30, 2016, be received as information.

Prepared by:

Roland Milligan, Director of Development and

Community Services

Date: November 30, 2016

Reviewed by:

Wendy Kay, CAO

W. Kay

Date: Hovember 30,2016

Submitted to:

Municipal Planning Commission

Date: December 6, 2016

MD OF PINCHER CREEK

November 29, 2016

TO:

Municipal Planning Commission

FROM:

Roland Milligan, Development Officer

SUBJECT:

Extension Request - Development Permit Application No. 2012-19

1. Application Information

Applicant(s):

John and Bev Krall

Location

Ptn. SE 19-7-2 W5M

Division:

5

Size of Parcel:

101.16 acres

Zoning:

Agriculture - A

Development:

Single Detached Residence

2. Background

- History of this permit is as follows:
 - June 13, 2012 Original Permit Issued
 - July 21, 2014 Six month extension provided by the Development Officer, pursuant to Section 20.2.
 - October 8, 2014 One year extension provided by the Municipal Planning Commission.
 - November 9, 2015 One year extension provided by the Municipal Planning Commission.
- Pursuant to Section 20.1(b) of the LUB, unless the development has not been completed in two (2) years from the date of issue of the permit, the permit expires.
- Section 20.2 of the LUB does provide authority to the Development Officer to extend the validity of the Development Permit for six months.
- Upon the six month extension, all other requests must be provided for by the MPC.
- There are no provisions in place regarding the number of extensions provided to the applicant.
- In an email, received on November 29, 2016 (Enclosure No. 1), the applicant is requesting another extension.

3. Discussion

- The applicant has provided an update regarding the status of their development to date.
- The applicant also states that new energy code regulations have delayed final house plans.
- In order to secure building permits, a valid development permit must be in place.

Recommendation

That the Municipal Planning Commission grant a one (1) year extension for Development Permit Application No. 2012-19, making the permit valid until December 6, 2017.

Enclosures

Supporting Documents:

Email from applicant, dated November 29, 2016 Enclosure 1 Development Permit Application No. 2012-19 Enclosure 2

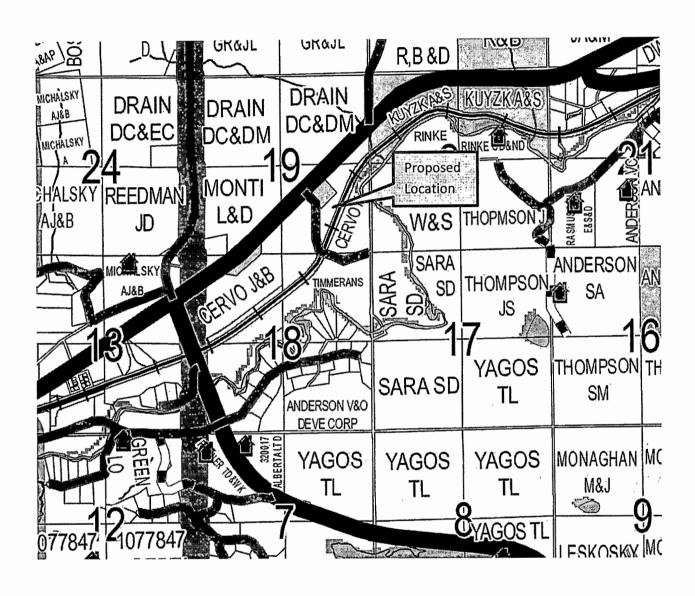
Respectfully Submitted,

Roland Milligan

Reviewed by: Wendy Kay, CAO (5-Kay November 30, 2016

Location of Proposed Development

Portion of SE 19-7-2 W5M



Tara Cryderman

Subject:

FW: John & Bev Krall Development Permit #2012-19

From: John Krall [mailto:john.w.krall@gmail.com]
Sent: Tuesday, November 29, 2016 6:19 PM

To: Roland Milligan < AdminDirDev@mdpinchercreek.ab.ca > Subject: John & Bev Krall Development Permit #2012-19

Roland

Nov 29 2016

Roland regarding development permit #2012-19 This is were we are at to the present date

- -We have installed a 1200 meter road
- -Fenced the property
- -Constructed a 1500 sq foot Agricultural Shop
- -Brought in electrical service in to site
- -Water lines installed to water well site
- -Water Lines and power install to future new home
- -Construction Drawings for new home are 95 % complete

Bev and myself have been working on the house design since June and were hoping to commence construction in the late fall however as of Nov 1 the new energy code has come in effect which has slow down the design. In order to complete the design there are wall, door, window and ceiling assemblies that need to submitted regarding there rfi efficiency also heating, cooling, ventilation lighting motor etc. also require shop drawing for there efficiency. The Permitting and New home warranty people both require the information. Our home far surpasses the new code however the information still needs to be put forth to both parties. We are asking for a 6 month extension to complete permitting and new home Warranty. it may not require that much time to complete however we do require a active development permit in place.

Thanks John & Bev Krall



SCANNE

ADMINISTRATION OFFICE P.O. BOX 279 PINCHER CREEK, ALBERTA TOK 1WO PHONE 627-3130 • FAX 627-5070 E-MAIL: info@mdpinchercreek.ab.ca www.mdpinchercreek.ab.ca

MUNICIPAL DISTRICT OF PINCHER CREEK NO. 9 DEVELOPMENT PERMIT **DEVELOPMENT PERMIT No. 2012-19**

This development permit is hereby issued to:

NAME:

John and Bev Krall

ADDRESS:

P.O. Box 117

Diamond City, AB T0K 0T0

In respect of works consisting of:

• Single Detached Residence

 $(approx size - 111.48 \text{ m}^2 / 1200 \text{ ft}^2)$

On land located at:

Ptn. SE 19-7-2 W5M

and as described on plans submitted by the applicant.

This permit refers only to works outlined in Development Application No. 2012-19

and is subject to the Condition(s) contained herein:

Condition(s):

- 1. That this development meets the minimum provisions as required in Land Use Bylaw 1140-08.
- 2. That the applicant enters into a Development Agreement with the MD regarding access to the parcel.

This permit becomes effective the 13th day of June, 2012, unless an appeal pursuant to section 686(1) of the Municipal Government Act is lodged within fourteen (14) days.

SIGNED: Das luik Roland Milligan, Development Officer

THIS IS NOT A BUILDING PERMIT

IMPORTANT - See Attached

The development outlined above is subject to the following conditions:

- (a) This permit indicates that only the development to which it relates is authorized in accordance with the provisions of the land use bylaw and in no way relieves or excuses the applicant from complying with the land use bylaw or any other bylaw, laws, orders and/or regulations affecting such development.
- (b) This permit, issued in accordance with the notice of decision, is valid for a period of two (2) years from the date of issue. If, at the expiry of this period, the development has not been completed, an extension must be requested.
- (c) If this development permit is issued for construction of a building, the exterior of the building, including painting, shall be completed within twenty four (24) months from the date of issue of this development permit
- (d) The Development Officer may, in accordance with section 645 of the Municipal Government Act, take such action as is necessary to ensure that the provisions of this bylaw are complied with.
- (e) Construction undertaken in accordance with this development may be regulated by the provincial building requirements. The applicant / owner / developer assumes all responsibilities pertaining to construction plan submissions, approvals and inspections as may be required by Alberta Labour.
- (f) Any development commenced prior to this permit being valid is entirely at the risk of the owner and/or applicant.

NOTE: Information provided in this application or generated by this application may be considered at a public meeting.

Inspection Information

Alberta Safety Codes -1-866-421-6929 — Call directly to speak with a Safety Code Officer for answers to any questions you may have about permits and / or inspections.

To obtain the necessary permits for the following types of construction, please contact:

	•				Per	mits	
Agency Name	Phone .	Fax	Website	Building	Electrical	Gas	Plumbing
Superior Safety Codes Inc.	(403) 320-0734 1-877-320-0734	(403) 320-9969	www.superiorsafetycodes.com	Yes	Yes	Yes	Yes
The Inspections Group Inc.	(780) 454-5048 1-866-554-5048	(780) 454-5222 1-866-454-5222	www.inspectionsgroup.com	Yes	Yes	Yes	Yes
Davis Inspection Services Ltd.	(403) 275-3338 1-800-639-0912	(403) 275-9790	www.davisinspections.ca	Yes	Yes	Yes	Yes
Park Enterprises	(403) 329-3747 1-800-621-5440	(403) 329-8514	•	Yes	Yes	Yes	Yes

Please Note: Fire Permit inquiries are to be directed to the Pincher Creek and District Fire Hall at 403-627-5333.